International Telecommunication Union

WORLD RADIOCOMMUNICATION SEMINAR 2012

GENEVA, 3-7 DECEMBER 2012

www.itu.int/ITU-R/go/WRS-12



Commenting on AP30* Special Sections

Workshop on Space Plan services (AP30/30A/30B)

Presented by SSD Space Notification and Plans Division



Commenting on Special Sections

BR Examination

on proposed satellite network identifies affected Administrations

Publication of results in BR IFIC Special Sections

Affected Administrations have 4 months to comment

i.e to inform BR and Notifying Administration of their agreement for interfering OR their request for coordination/objection







Commenting on Special Sections

Publications subject to comments:

- AP30/E/, AP30/E/, AP30-30A/E/ (Part A)
- AP30-30A/F/C/
- AP30B/A6A/

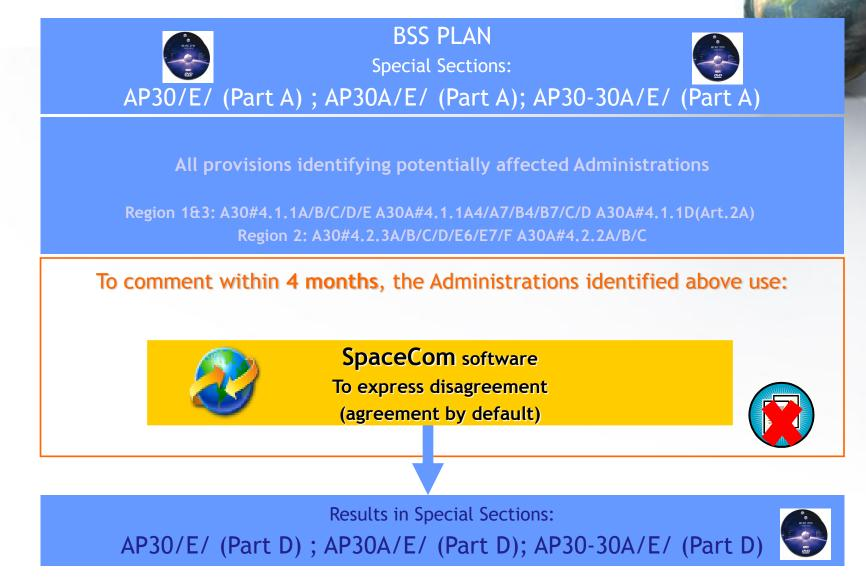


Publications NOT subject to comments:

- AP30/E/, AP30/E/, AP30-30A/E/ (Part D, B, C)
- AP30-30A/F/D/
- AP30B/A6B/
- AP30B/A7/
- RES49/
- Part S-I, II, III



Commenting on AP30*/E Part A Special Sections



Commenting on AP30-30A/F/C Special Sections

SOF in planne Special Sec AP30-30A/	ction:
BR examination under: AP30#4.1.1D AP30#4.2.3D	BR examination under: RR 9.7 AP30#7.1 AP30A#7.1
To comment within 4 months, the Adm	ninistrations identified above use: NO Telefax to BR / notifying Adm

SpaceCom software To express disagreement (agreement by default)

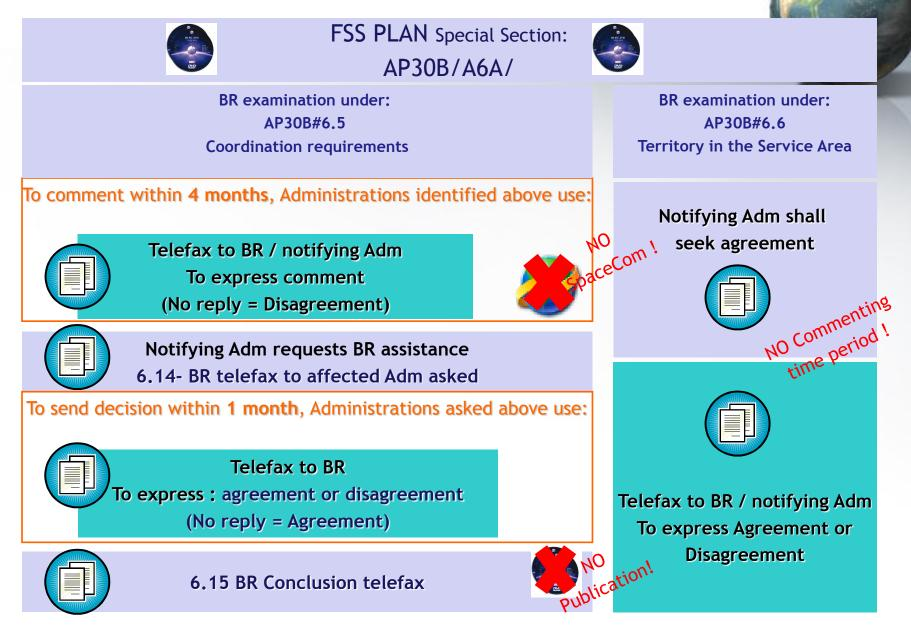
Telefax to BR / notifying Adm To express comment (disagreement by default)

Results in Special Section: AP30-30A/F/D/





Commenting on AP30B/A6A/ Special Sections

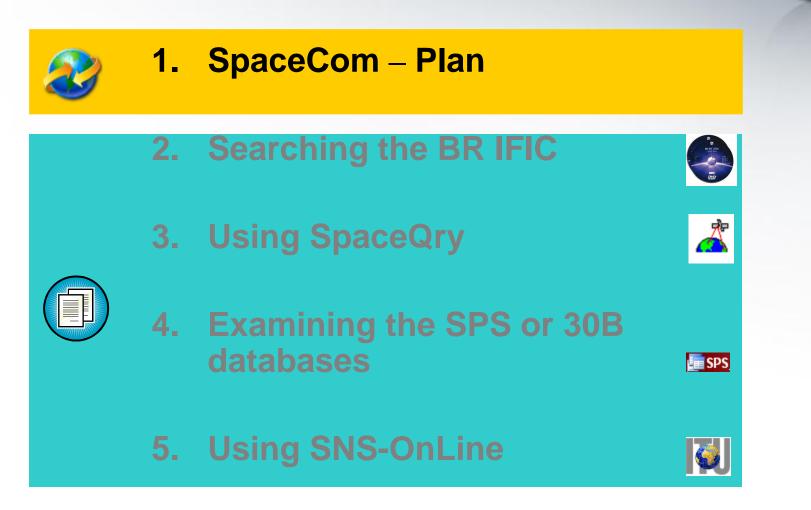


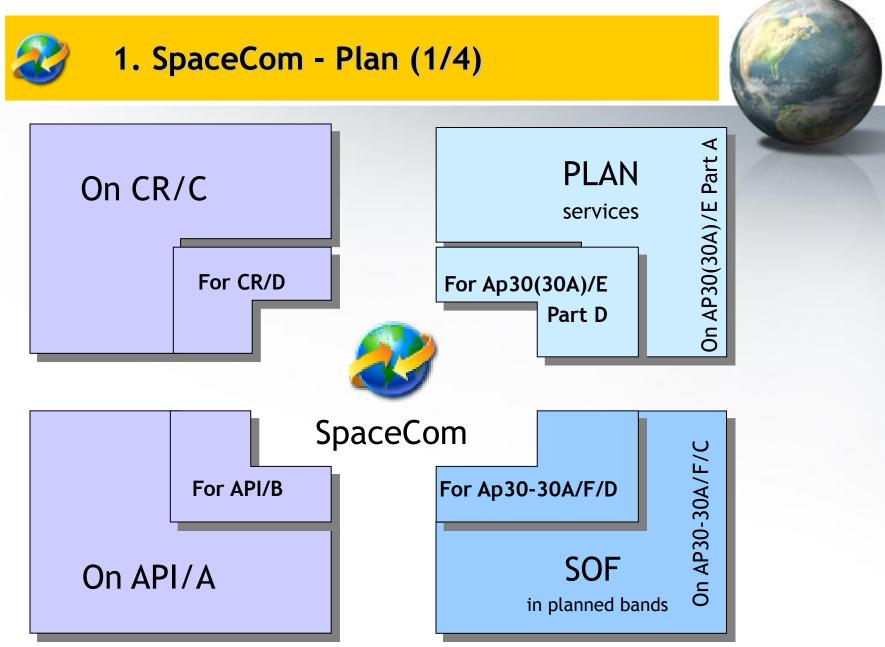
To comment: how identifying administrations affected by a proposed satellite network?

1. SpaceCom – Plan

- 2. Searching the BR IFIC
- 3. Using SpaceQry
- 4. Examining the SPS or 30B databases
- 5. Using SNS-OnLine

30B and SPS report – detailed information cf. 30B and SPS workshops To comment: how identifying administrations affected by a proposed satellite network?







Publish BR IFIC AP30*/E Part A





Notifying Adm.

Capture comments 4 months time-period



Publish BR IFIC AP30*/E Part A







Notifying Adm.

Complete, validate, Send comments file

*d***RAR**



ITU-R

Only SpaceCom files Receivable





Analyses comments Creates SpaceCom draft mdb AP30*/E Part D



Notifying Adm.



Notifying Adm.

Validate Draft Part D

1month time-period Send Draft Part D file

View SpaceCom Draft Part D mdb

BR IFIC with posted SpaceCom Draft mdb

Draft mdb

Draft mdb





Publish BR IFIC with AP30*/E Part D

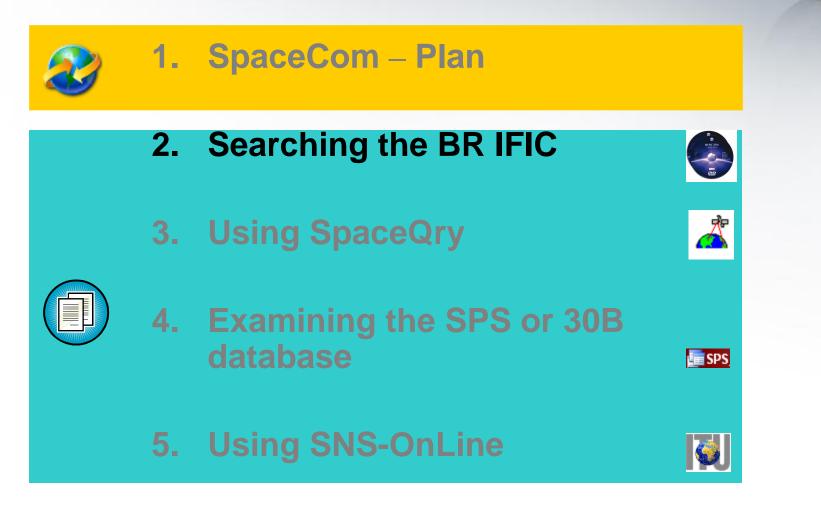
18 IFIC 2710

DVD



Practice in next session of the workshop

To comment: how identifying administrations affected by a proposed satellite network?



2. Searching the BR IFIC (1/3)

The main steps are:





in the user's computer

- b. Click on BR IFIC Publications
- c. Click on Special Sections / AP30*
- d. Open each AP30/E, AP30A/E, AP30-30A/E Part A, AP30-30A/F/C or AP30B/A6A Special Section (PDF format)
- e. Use the Adobe Acrobat "Find" tool to search for the 3 digits abbreviation of the subject administration
- f. Note the name of the affecting network and the provision number

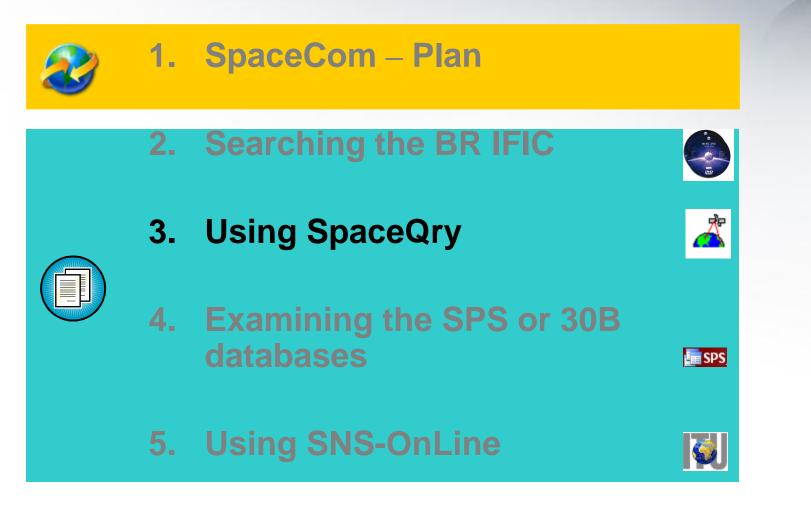
2. Searching the BR IFIC (2/3)

	W BRIFIC SPACE					2	
	BR IFIC 2	2723 Internai Informa (Space	tional Frequency tion Circular Services)	•	10.07.20)1 2	
b.	BR IFIC Publications Databases As received (Res.55) Preface Cost Recovery	Special Sec ALL AP30-30A/E AP30/E AP30A/E AP30B/A6A	AL PAR PAR	L	inistrations		•
	BR Software BR Circular Letters	AP30B/A6B API/A	BR IFIC PUBLIC	ATIONS – TABLE OF CO	DNTENTS		P308/A6A of Contents
d.	SPECIAL SECTION / PART I	PLAN RESPONSIBLE A PART ADM. S	DMINISTRATION INTERG. ORG.	NAME OF THE SPACE S	TATION ORB. POS. 5	NAME OF THE ASSOCIATED EARTH STATION	IDENTIFICATI ON NUMBER 112559007
u.							
	Search Exit			عربى	English #	文 Español França	is Русский

2. Searching the BR IFIC (3/3)

												COLUMN TRACE	and the second second
	30B-A6a	a0220.pdf-Adol	be Reader							\rightarrow			
		•											
Fichier	Edition	Affichage Fenêtre	e Aide									×	
1	F			1 / 100	$ \bigcirc \bullet [$	58.2%	•		₹ Out	ils C	omment	taire	-
Ľ					UHT	ITU				5UI	•		Э.
~		UNION INTERNATIONALE I BUREAU DES RADI	DES TELECOMMUNICATI IOCOMMUNICATIONS		ON AL TELECOMMUNI DIOCOMMUNICATION I		ION		RNACIONAL DE TELECOMUN SINA DE RADIOCOMUNICACIO		CITU.		
		RÉSEAU À SATELLITE SATELUTE NETWORK RED DE SATÉLITE		SIRIUS-30B	-5E-5	SPEC	TION SPÉCIA CIAL SECTION CIÓN ESPEC	N No.	AP30E	B/A6A/220)		
		ADM. RESPONSABLE RESPONSIBLE ADM. ADM. RESPONSABLE	S	LONGITUDE NOMINAL NOMINAL LONGITUDE LONGITUD NOMINAL		BR IF	FIC / DATE FIC / DATE FIC / FECHA		2723 / 1	10.07.201	2		
		NOTIFIÉ AU NOM DE NOTIFIED ON BEHALF OF NOTIFICADA EN NOMBRE D	Œ			IDEN	ÉRO D'IDEN TIFICATION ERO DE IDE		, 112	559007			
		RENSEIGNEMENTS REÇUS	PAR LE BUREAU LE/IN	FOR MATION RECEIVED	BY THE BUREAU ON /	INFORMACI	ÓN RECIBIO	A POR LA O	FICINAEL	23.01.20	12		
				AP JUD-A GAUZZU, p	at - Adobe Keader							· · · · · · · · · · · · · · · · · · ·	
			Fi	chier Edition Affichage	e Fenêtre Aide								×
			t i	🔁 🖨 🦆		93 /	100 () 🕀 [78.4% 💌 📘 🚱] 🖻 🛂	0	utils Com	nentaire
												SUI	▼●▶× ^
				Administration					istrations and/or satellite инистрации и/или спутн			•	élite afectadas
					文影响的土官部门	仰/與上生內	зя / затро	нутые адм	инистрации и/или спутн	иковые сети /	ه المتاثر ۷۵ لإدارات و	او الشبخات السائليا	
					A5 Coordinations	A1f1 Notifying adm.	A1f3 Inter. sat. org.	BR80 Status of identified network	A1a Sat. Network / A1b Plan beam identification	BR6a Id. no.	A4a1 Orbital long.	BR79 Max. degradation	
					,	,		Apj Ap Aj 附	9.30B, Art.6, § 6.5 - Annexe 4 p.30B, Art.6, § 6.5 - Annexe 4 9.30B, Art.6, § 6.5 - Anexo 4 求30B, 第6条,第6.5段-附件4 B, CT. 6, п. 6.5 - Дополнение 4				
								-	в, ст. 6, п. 6.5 – дополнение 4 التذييل 30B، المادة 6، الفقرة – 5.6 اللا				
				52	2.1 (6/4 GHz)	ALB		Allotment	ALB00000	90558006	4.13 E	15.705	
						CME CTI	RAS	Allotment List	CME00000 RASCOM-1F	90558053 103559025	7.98 E 2.9 E	8.014 7.842	
								List	RASCOM-2F	102559002	2.9 E	4.842	1
			2			CYP		Allotment	CYP00000 NOR00000	90558062	0.5 E	2.450	<u> </u>
						SUI		Allotment	SUI00000	90558192	9.45 E	4.393	
						TUN TUR		Allotment Allotment	TUN00000 TUR00000	90558202 90558203	5.74 E 8.5 E	15.220	 P
				60	2.1 (13/10-11 GHz)	AT.R		Allotment		90558006	4.13 R	12.018	-1

To comment: how identifying administrations affected by a proposed satellite network?

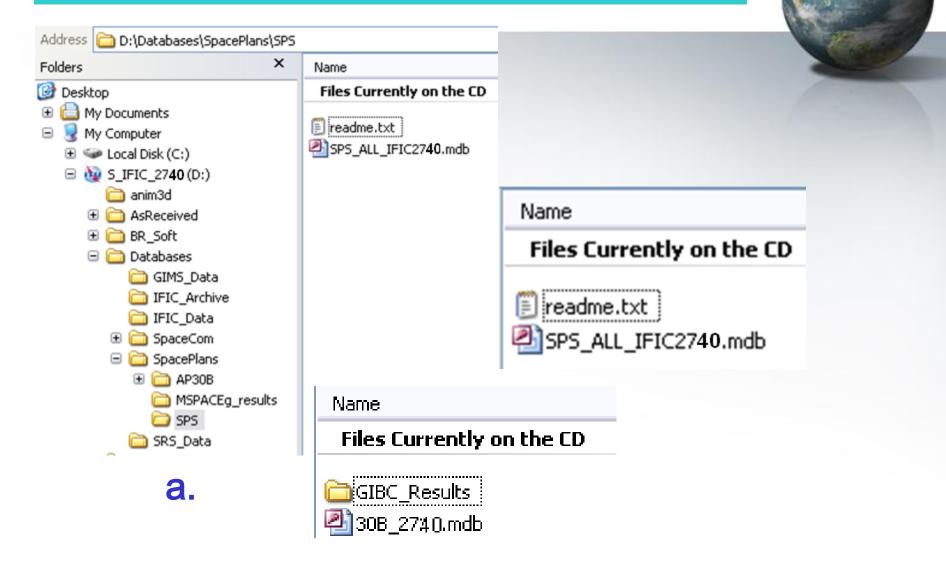


3. Using SpaceQry(1/5)

The main steps are:

- a. Copy the SPS or A30B databases from the BR IFIC DVD ROM or the ITU website to the user's computer
- b. Open the SPS/30B database with SpaceQry
- c. Search networks published in the BR IFIC
- d. Select a network
- e. Click "show coordination info"

3. Using SpaceQry(2/5)



3. Using SpaceQry(3/5)

elect SRS or Plan Databases	? 🗙	
Look in: 🧀 SPS	✓ ← È ☆ II·	
SPS_ALL_IFIC2740.mdb		С.
	🛞 Standard Query:	
	🕅 Overlap Criteria 🛛 🔀 Quick Que Q Query Type 📑 General Criteria	
ile name: SPS_ALL_IFIC2740.mdb iles of type: MS-Access	Notification Reason	0
b.	Administrative Criteria	Organization : Q
	BR Network ID :	🚺 BR Status : 🔍
	Publication Number : 2740	Publication Part :
	- Sorting Order	
	Administration Orbital Position Notification reason Publication Num	C Adm Identification C BR Identification nber C Satellite Name C BR Status

3. Using SpaceQry(4/5)

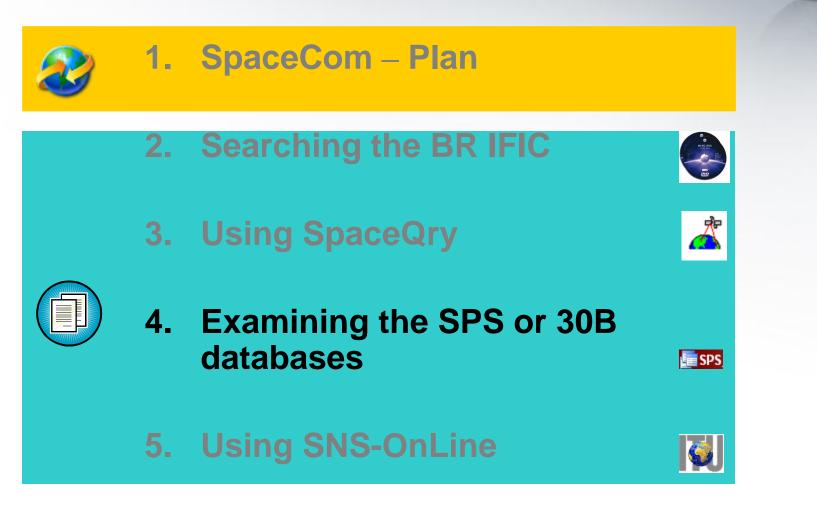
																Check	
3	ipace Inte	rnatio	nat Fi	reque	ncy Info	rmation	Circular	[SPS	_ALL_IFIC2	27.40]						A.S.	W.
ø		Q)			- 5	()	?				Use IFIC						a series
				List	of (7) Space	Network	s / Earth St	ations for S	PS_ALL_IFIC	2723							
+/·	Notice ID	Adm	Org	Туре	Sa	atellite Na	me	Orbital Position	Statio	n Name	Rs		ate eived			f.	
Α	112552004	G		G	UKPAC BS	S-1		172.00			В	16.0	2.2012				
Α	112555005	G		G	USAT-67W	7		-67.00			В	06.0	3.2012				
Α	112554002	IRN		G	IRANDBS:	🛅 Spac	ce Intern	ational F	requency	Informat	ion Circu	ılar	[SPS_AL	L_IFIC27	40]		
Α	112552003	PNG		G	AFRISAT I					കിത്തി					1	Lise IEIC	filter 🔽 👽
Α	112554003	PNG		G	AFRISAT (<u> </u>				050 1110	
Α	112552005	PNG		G	PACIFISA1		Notice Deta								_		
Α	112552006	PNG		G	PACIFISA1	- 🔁 ''	D: 11255	2004 Plar	n: WRC-00 D)L Date R	ovd: 16.02.	2012		Status: 24	IFIC N	No/Part: 2	2740 / ss
d	l.					Actio		atellite Deta ne: UKPAC		_ `_	xGain (dE	3i) Rad	nal Long: [172.00	Toleran	ce East: ce West: clination:	.05 .05 .00

25

3. Using SpaceQry(5/5)

🔀 List of 4	Affected N	etwor	ks fo	r 112	552004						_ [
2 📢			6	מ	?							
			List	of (12) L	ist of Affected Netwo	rks fo	r 112552	2004				
Coordination Provision	Agreement Code	Adm	Org	Ctry	Satellite Name	F	Orbital Position	Affected Network	Rsn	In Statu:	s Cau	
A30#4.1.1E	I	CYP			KYPROS-ACHILLEA	S.	174.00	111520240	С	50		F
A30#4.1.1E	I	F			F-SAT-E-164.1E	A A .			(
A30#4.1.1E	I	F			F-SAT-E-170.5E	2	Plan C	oordinatio	n for	Netw	ork: .	•• 🖃
A30#4.1.1E	I	PNG			PACIFISAT C/KU-3	Þ	- •		e) (C)	600	1
A30#4.1.1E	I	USA			INTELSAT7 177E	F		Plan Coo	rdinatio	on Rea	uiremen	ts
A30#4.1.1E	I	USA			INTELSAT7 177E					11255		
A30#4.1.1E	I	USA			INTELSAT7 178E	IFIC	Cino	Provision		Status	Adm	Org
A30#4.1.1E	I	USA			INTELSAT7 178E	27	723	A30#4.1.1A		I	TON	
A30#4.1.1E	I	USA			INTELSAT8 178E						USA	
A30#4.1.1E	I	USA			INTELSAT8 178E			A30#4.1.1B		Ι		
A30#4.1.1E	I	USA			USASAT-14K			A30#4.1.1D)	Ι		
A30#4.1.1E	Ι	USA			USASAT-14K			A30#4.1.1E		Ι	СҮР	

To comment: how identifying administrations affected by a proposed satellite network?

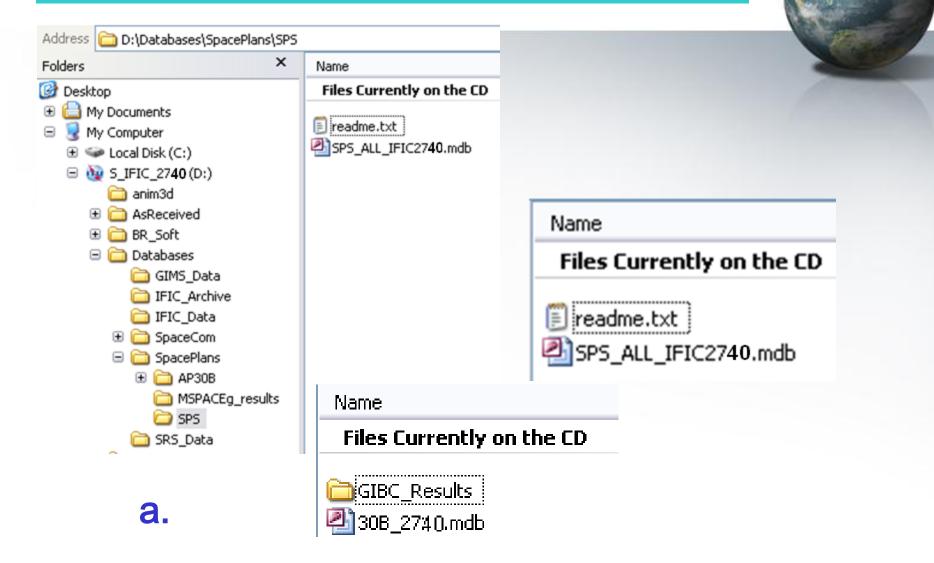


4. Examining the SPS or 30B databases(1/4)

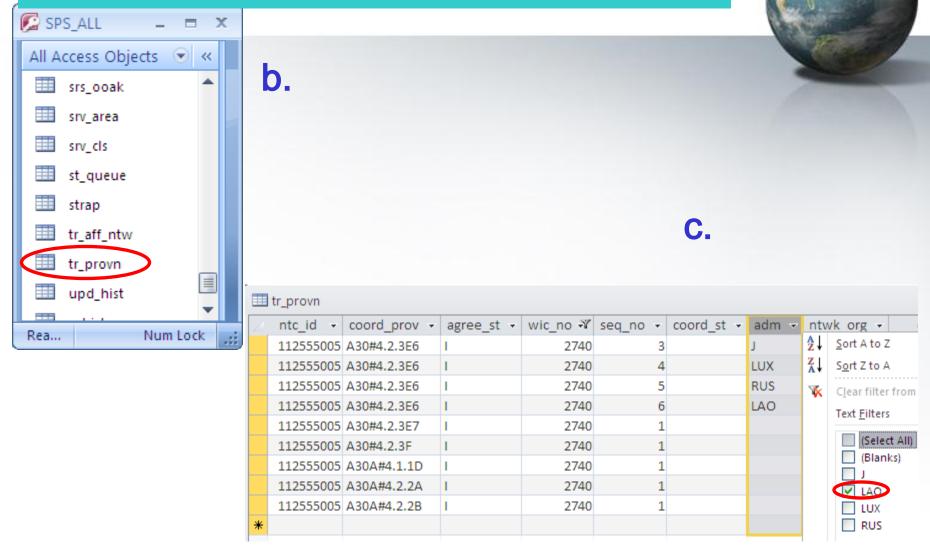
The main steps are:

- a. Copy the SPS or 30B databases from the BR IFIC DVD ROM or the ITU website to the user's computer
- b. Open the SPS/30B database using Microsoft ACCESS. Open the "tr_provn" table
- c. In the "adm" field, use the "filter for" tool to find the relevant records of the affected administration
- d. Note the notice ID, BR IFIC no. and the provision number of the affected network
- e. Repeat steps c) to e) with the "tr_aff_ntw" table

4. Examining the SPS or 30B databases(2/4)



4. Examining the SPS or 30B databases(3/4)



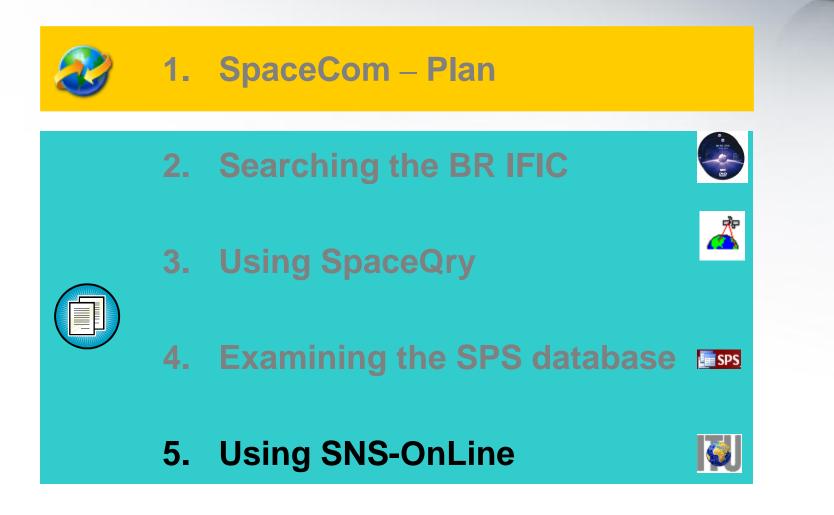
4. Examining the SPS or 30B databases(4/4)

	tr_provn						
\geq	ntc_id 🕞	coord_prov 👻	agree_st 👻	wic_no 🌱	seq_no 👻	coord_st \prec	adm 🌱
	112555005	A30#4.2.3E6	I	2740	6		LAO

d.

_	tr_aff_ntw							
	ntc_id 🖓	coord_prov	Ŧ	agree_st 👻	aff_ntc_id 👻	adm 👻	ntv	vk_org 🚽 🗠 d
	112555005	A30#4.2.3E6		I	97520363	В	Az↓	Sort A to Z
	112555005	A30#4.2.3E6		I	98500237	USA	Z↓	S <u>o</u> rt Z to A
	112555005	A30#4.2.3E6		I	102556001	USA	*	Clear filter from a
	112555005	A30#4.2.3E6		I	104500485	В		Text Filters
	112555005	A30#4.2.3E6		I	108520178	HOL		
	112555005	A30#4.2.3E6		I	109520263	J		(Select All)
	112555005	A30#4.2.3E6		I	110500126	LAO		Blanks)
	112555005	A30#4.2.3E6		I	110520220	LUX		
	112555005	A30#4.2.3E6		I	110520363	RUS		
	112555005	A30#4.2.3E6		1	311500051	USA		LAO

To comment: how identifying administrations affected by a proposed satellite network?



5. Using SNS-OnLine (1/3)

The main steps are:

- a. With your TIES account, connecting http://www.itu.int/sns/plans.html
- b. Input data and Submit
- c. "See TSUM" of the selected network
- d. Use the "Find" facility in the Coordination requirements to find the relevant records of the affected administration

5. Using SNS-OnLine (2/3)

b.

Radiocommunication Space Network Systems Online Pace Plans Query System NETWORKS INFORMATION	
? Space Plans Query System	
NETWORKS INFORMATION	
Enter data or enter notice identifi	er
Satellite Name : NSS-BSS 134E	
Notifying Administration : Notice identifier :	
Network Organization :	
Longitude (from) : 180 (to) : 180	
Select plan then click 'Submit' to run query or 'Cancel' to restart	
BSS Plans & Lists (AP30/30A)	
• Region 1&3 • Region 1&3 Feeder-link • Region 2 • All • Downlink (AP30) (AP30A) (AP30/30A) • All	
⊙ Article 4 (Seeking agreement) ○ Article 5 (Notification) ○ Due Diligence (Res.49) ○ PLAN/List	01
Guardbands (Space Operation Functions)	
○ Article 2A (Coordination) ○ Article 11 (Notification) ○ All	
or	
□ FSS Plan (AP30B)	
Article 6 (Seeking agreement)Article 8 (Notification)Due Diligence (Res.49)PLAN/List	t ().

34

5. Using SNS-OnLine (3/3)

				() .				
SATELLITE C NAME	ATE	GORY DATE RECEIF	OF NO PT ID	OTICE	PLAN ADM NTW ID. ORG	K LONG	ITUDE DETA	ILS STAT	US BR IFIC
<u>NSS-BSS</u> 134 <u>E</u>	В	19.07.2	010 11	0552010	00DN HOL	134	See TSU		<u>2682</u>
					COORDINATIO	N			
		Provision	Statu	s BR I	IC Coord. Status	Admin. 1	Ntwk Org. C	ountry	
	,	A30#4.1.1A	Ι	2682		CHN			
Ŭ).	A30#4.1.1A	Ι	2682		NRU			
		A30#4.1.1A	Ι	2682		PNG			
		A30#4.1.1A	Ι	2682		RUS			
		A30#4.1.1B	Ι	2682		CHN			
		A30#4.1.1B	Ι	2682		HOL			
		A30#4.1.1B	Ι	2682		J			
		A30#4.1.1B	Ι	2682		LAO			
		A30#4.1.1C	Ι	2682					

Web links for further information

SpaceCom software:

http://www.itu.int/en/ITU-R/software/Pages/spacecom.aspx

SpaceQry software:

http://www.itu.int/en/ITU-R/software/Pages/spaceqry.aspx

BR IFIC:

http://www.itu.int/ITU-R/go/space-brific/en

SPS/30B databases:

http://www.itu.int/en/ITU-R/space/plans/Pages/AP30-30A.aspx http://www.itu.int/en/ITU-R/space/plans/Pages/AP30B.aspx

SNS On line:

http://www.itu.int/sns/



Your questions are welcome

Main contact person for Space Plan Services: Mitsuhiro.Sakamoto@itu.int

Presenter: Veronique.Glaude@itu.int





37