

-
- ----

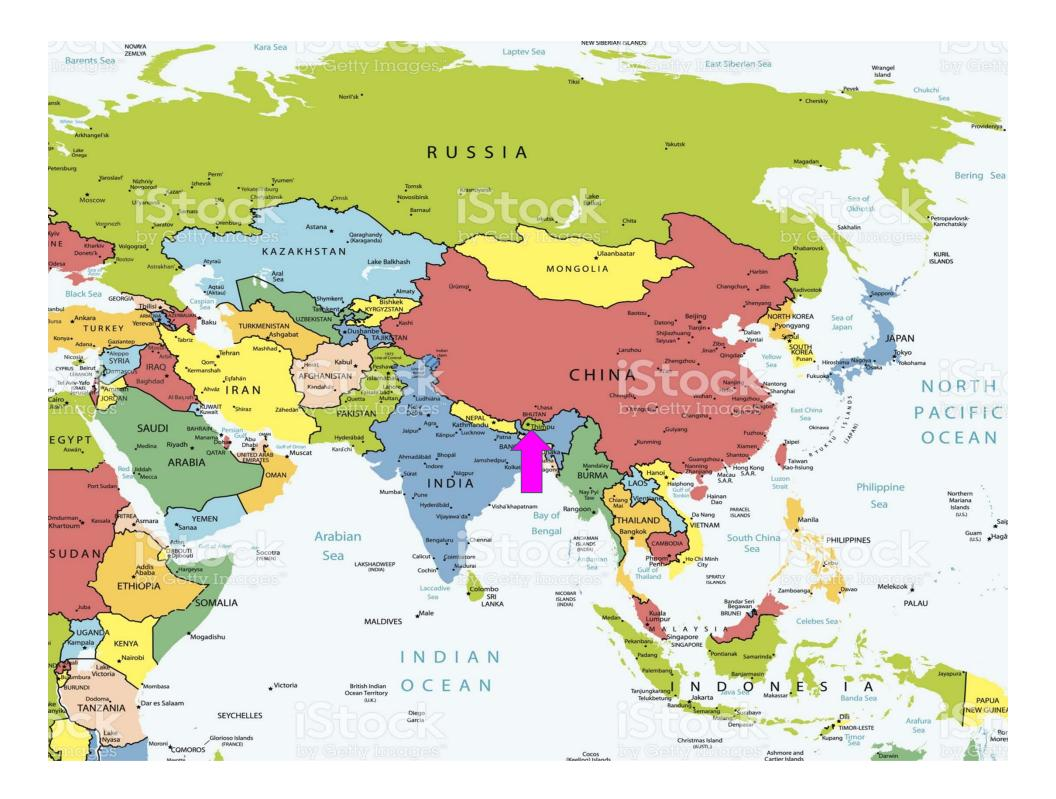


Bhutan & Satellites

Jigme Tenzing Chief ICT Officer Dept of IT & Telecom



© 2017 Department of IT and Telecom

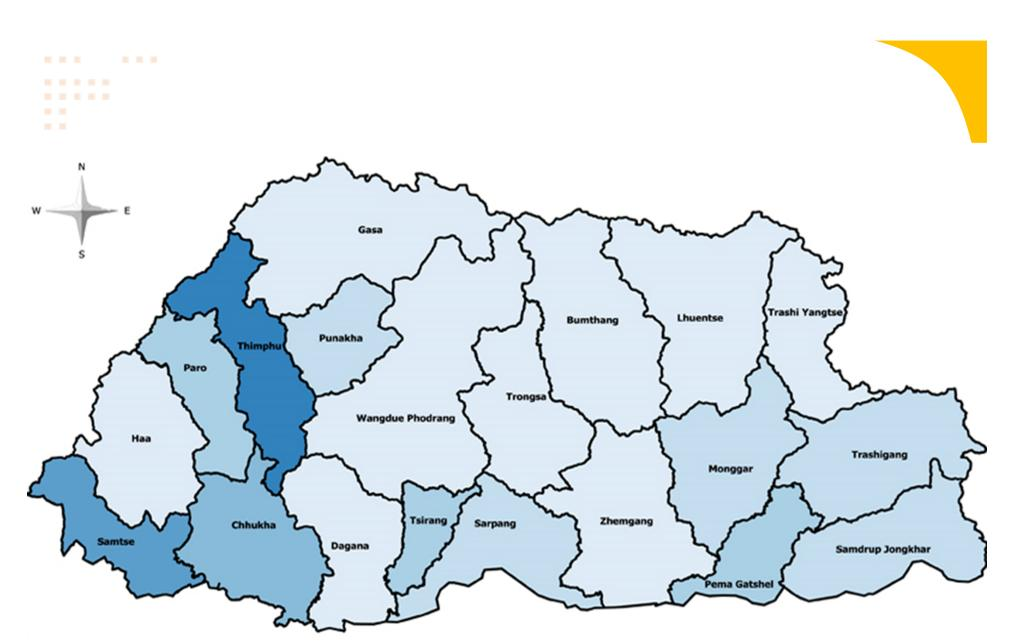


Bhutan & Satellites


- → Connectivity to remote rural communities
- → Connectivity Redundancy
- →GIS mapping for planning & development
- → Disaster Management





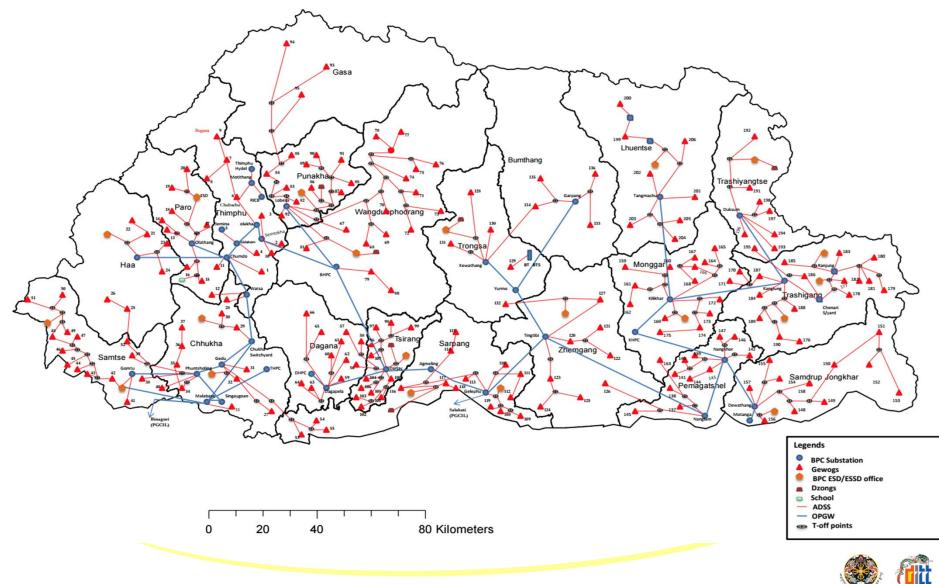


	Density of population per sq km
	<14
١	1425
١	2536
	3646
	4657
	>57

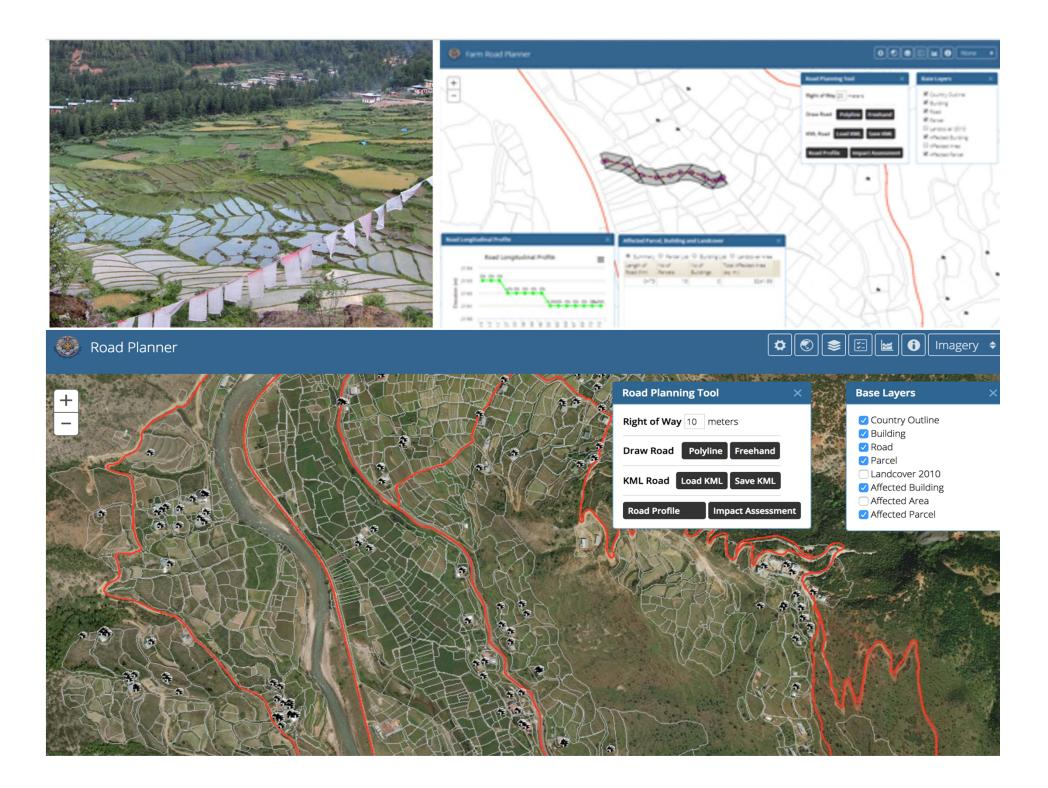





Dzongkhag wise Map



© 2017 Department of IT and Telecom





Bhutan & Space

→ Satellite Working Group
→ Division of Telecom & Space (DOTS)
→ South Asia Satellite: (GSAT9)
→ BIRDS 2 Project: Nano Sat (KyuTech)
♦ 3 Engineers sent to KyuTech





© 2017 Department of IT and Telecom

South Asia Satellite

GSAT 9 South Asia Satellite







.....

.

THANK YOU

jtenzing@dit.gov.bt



 $\ensuremath{\mathbb{C}}$ 2017 Department of IT and Telecom